## Gwent Wildlife Site/SINC Notification Form (WS/SO50/79)

## SITE SUMMARY

SITE NAME: Beacon Hill

GRID REF: SO515054

SIZE (approx.): 28ha

DATE OF SURVEY: 01/7/10

LOCAL AUTHORITY AREA:

WARD: Trellech United

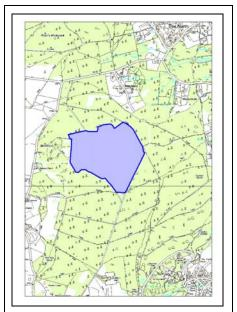
MAIN HABITAT TYPES PRESENT:

Habitat types	NVC type	Area (ha)
Lowland Heath	H12	
	Н8	
	H9	
	H18	
Track side species		
rich flora		
		total site
Open water		area:
(pond)		28ha

#### LBAP PRIORITY HABITATS/SPECIES PRESENT?

SURVEYOR(S): Lauri MacLean, Rebecca Price, Julie Smith, Gabrielle Horup

HEIGHT IN M: 250-295 SKETCH MAP OF SITES LOCATION:



Reproduced by permission of Ordnance Survey On behalf of HSMO. © Crown Copyright and Database right 2005. All rights reserved. Ordnance Survey License number: 100016400

**Lowland Heath:** Lowland heath is a Monmouthshire LBAP habitat and subject to a Local Habitat Action Plan. The Greater Gwent Biodiversity Action Plan for lowland heath currently only lists a few small fragmented areas with a target to re-establish 44ha. The 28ha of heathland restoration at Beacon Hill contributes towards the 44ha target set in the Monmouthshire LBAP.

Monmouthshire Species Action Plan:

Nightjar (Caprimulgus europaeus). European nightjars have consistently been recorded in the area and this is a species which is directly associated with heathland habitat.

**Hazel Dormouse (Muscardinus avellanus)**. The local records centre returned a hazel dormouse record (2002) immediately adjacent to the site.

## FULL DESCRIPTION OF SITE (including topography, adjacent land use, and boundaries etc.):

Beacon Hill lies within the Wye Valley AONB and is situated to the east of the village of Trellech, approximately 6 miles south of Monmouth. It is approximately 28ha in size and occupies an elevated position at 250-295m, lying on the Trellech plateau, overlooking the Wye Valley. The site has an overall gentle-moderate east facing slope. The soil type is a quartz conglomerate overlying Devonian Sandstones.

The site is fenced on all boundaries and enclosed by mature conifer plantations, part of a network of commercial plantations owned and managed by Forestry Commission Wales. These plantations interlink with a wider network of deciduous woodlands and semi-improved grasslands centred along the Wye Valley of national and local conservation importance. Cleddon Bog SSSI and FC's Broad Meend Plantation (also undergoing heathland restoration) lie approximately 1km to the south.

A number of paths and forestry tracks run through the site and a public bridleway forms part of the south eastern boundary of the site. The margins of many of the tracks support a herb rich community over the dry, interface supports the highest plant diversity of the site. The main point of entry is via a small car park off Beacon Road to the west of the site.

The interior of the site is unfenced, but the site's network of paths divides the site into six broad compartments. These have been clear felled at slightly different times and one compartment was subject to bracken control through herbicide spraying in 2009. As a result heathland vegetation height and relative species density varies between compartments. The site also contains two recently dug ponds.

Official Use Only: Site selected as a Wildlife Site/SINC?	YES 🖂	NO 🗌	Date: 2 feb 2012
•			

# **DETAILED SITE INFORMATION**

SITE OWNERSHIP: Including names of any tenants/graziers Name(s)			
HELD BY GWT			
Is/are the owner(s) i) aware of	of the site's nature cons	servation value? Yes 🛛 No 🗌	
ii) manag	ging the land sympathet	tically? Yes 🛛 No 🗌	
ııı) wıllın	g to manage the land sy	ympathetically? Yes No Unknown U	
Describe the access to the site:			
The main point of entry is via a	small car park off Beac	con Road (to the west of the site SO 510 052).	
A 41	41:4-7	V., M.	
Are there any public rights of way on the site?  Yes No I  If so please describe their location:			
A number of paths and forestr		the site and a public bridleway forms part of the south	
eastern boundary of the site.			
What is the current managemen	t at the site?	Are there any threats to the site?	
Site clear felled in 2005		Tree invasion	
Controlled burning, removing much of the		Bracken invasion	
humus layer (Feb and March 20 4 Welsh mountain ponies grazin	*		
Herbicide spraying to control b			
compartment			
Are there any invasive species p	resent?	Are there any protected species present?	
None recorded			

Please state the section(s) of the Wildlife Sites Guidance that this site qualifies under:

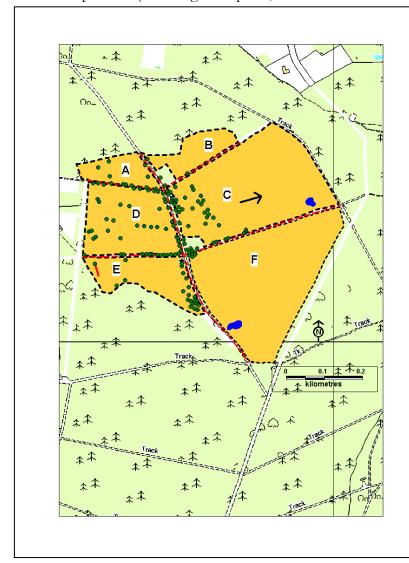
## H10 Heathland and grass-heath communities

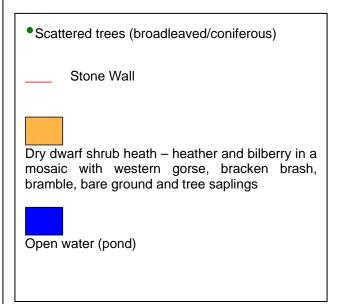
The site's species-rich track edges are a supporting reason under Section H5 Calcareous Grasslands.

Is the site part of any grant schemes? No Grant Scheme: End date

Does the site already have any designations? Yes No Designation:

Sketch map of site (including northpoint, scale and areas of the site of particular note):





Please list all additional survey information both past and present that relates to this site:

CCW Phase 1 survey (1991) SO50NW: Beacon Hill heathland site coded as coniferous woodland Steph Tyler – Walkover survey 2007, 2008.

Gwent Ecology Extended Phase 1 Habitat Survey, 2<sup>nd</sup> July 2010, including SEWBReC data search Gwent Ecology Heather Monitoring, 24<sup>th</sup> August 2010

Gwent Ecology - Breeding Bird Survey, Nightjar Survey, 2011

#### SPECIES LIST

#### Phase 1 Survey

A botanical species list is provided by the Gwent Ecology Phase 1 Survey.

A review of bird, mammal and plant records of SINC importance was undertaken as part of the survey and provides supporting reasons for SINC identification. The status of the birds as breeding/overwintering needs to be confirmed **See attached document** 

## Other records:

Trelleck bramble (Rubus trelleckensis), Beacon Hill, 2000, Gwent Rare Plants Register.

A significant number of moth records exist with SEWBReC for Beacon Hill, provided by a local recorder Ray Armstrong. There are many locally notable species including beautiful yellow underwing (*Anarta myrtilli*) at Beacon Hill, and cloaked carpet moth (*Euphyia biangulata*) and satin lutestring moth (*Tetheella fluctuosa*) both at Beacon Farm. Other records of interest near to Beacon Hill include polecat (*Mustela putorius*) Tintern Forest and small pearl bordered fritillary (*Boloria selene*) Cleddon bog.

Steph Tyler additional records:

- *Spergularia rubra* Sand Spurrey used to occur along the track. It's quite scarce in VC35 and a genuine heathland species.
- Yellow wort

## **OFFICE USE ONLY**

Site no.:

Please note: The data on this form may be held in accordance with the Gwent Wildlife Trust's registration under the Data Protection Act 1996